EUPHORIA celebrating happiness and joy



Image credit: Unsplash

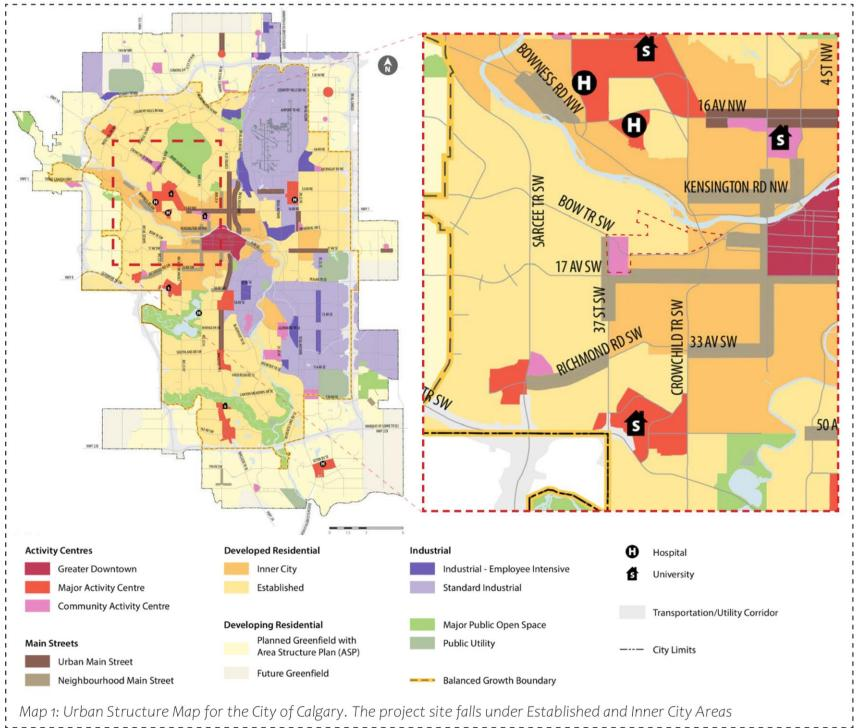
The area around Westbrook/Shaganappi LRT station suffers with lack of urban form, disparate context and collection of existing low-density land uses with plenty of opportunities for contact with nature.

This project **integrates new and more intensive land uses** into this gap in the urban fabric and **responds to and reconnect with the surrounding landscape and urban context.**

EUPHORIA - a new destination, connects the cultural life of Calgary, while sustaining life through ecological resilience and well-being

PLANNING DOCUMENTS

Site Analysis

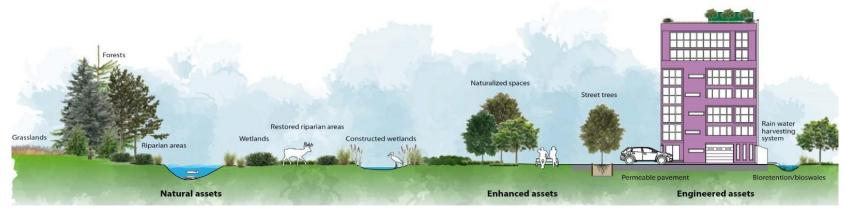


Map Sourced from: Phase 1 Critical Planning Document

Following the alignment of all the critical planning documents, Euphoria falls under major activity center and development zones:

- Community Activity Centre
- Neighbourhood Main Street
- Inner City and Established Developed Residential





CRITICAL LEARNINGS

 Addressing the Bow Trail & removing the barrier between the community of Shaganappi and the rest of the communities

 Recognizing that the Main Street is pedestrian and transit oriented

 Highest densities occurring within 400m of Primary Transit Network, Activity Centers and Main Street

Preserving Ecology

Image Credit: Westbrook ARP

OUR VISION & GUIDING PRINCIPLES

ahappy community

Ecology







Image Credit: Pixabay

Well-Being





Mental & Physical Well-Being





Cultural Heritage Preservation













Multi-Generational Housing





Community Resource Bank









ဂို ခိုို Human Centric



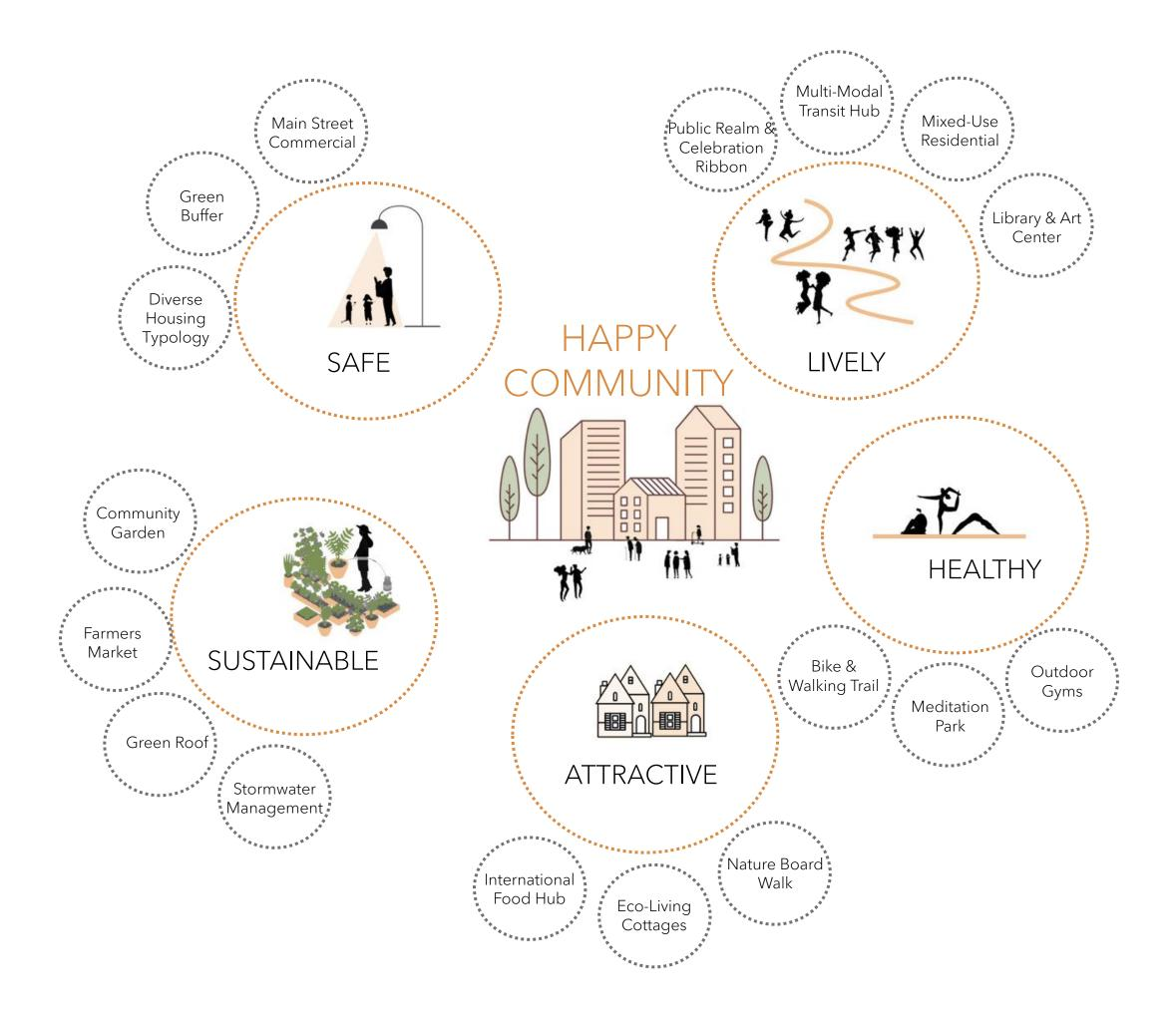


Transit-Oriented Development

THE PROCESS

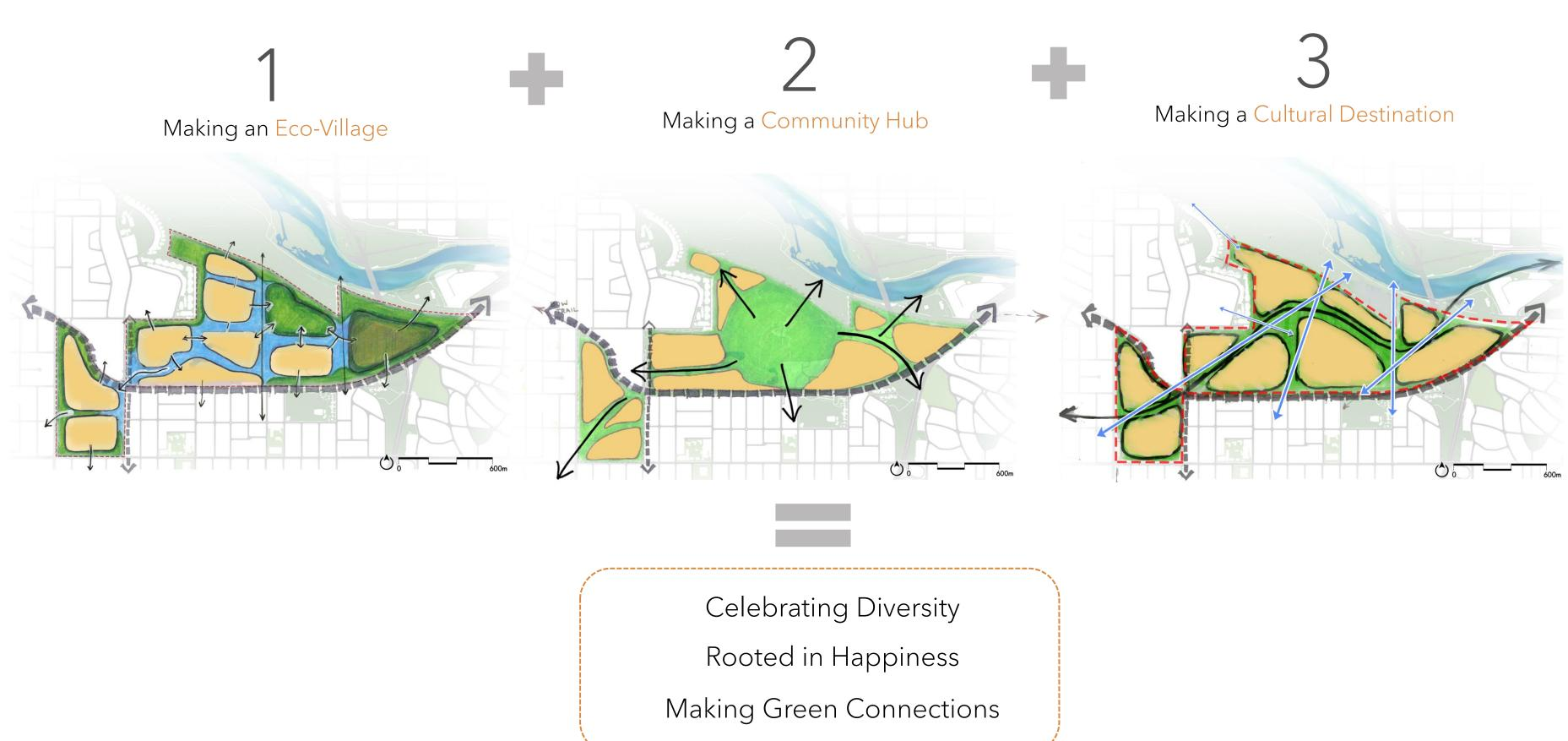
Constructing a Happy Community

What really makes a happy community



THREE CONCEPTS

And The Chosen One



THE PROCESS Constructing a Happy Community

Three interlinked layers merge together within the site with its ecology, its prosperity, and its culture.

Through this, the proposal suggests happy city planning movement while providing a realistic long-term site strategy to catalyze the community around it.

Neighbourhood Zone

Inspirations





Madison Square Park, USA

Elevated Boardwalk



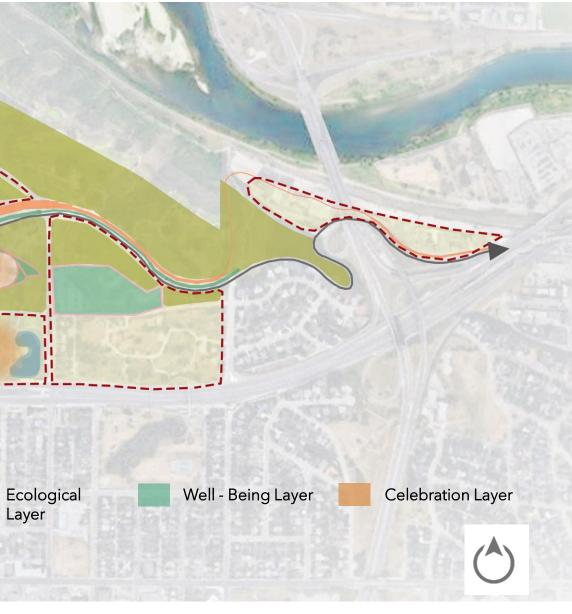
LeBreton Flats, Ottawa

Green Spaces for Recreation



Madison Square Park, USA

Human Scale | Always Active | Deeply Sustainable



Aquaponics Food Production System

Regen Villages, Netherlands

Eco-Living Cottages



Regen Villages, Netherlands

PLANNING MAP OVERLAYS

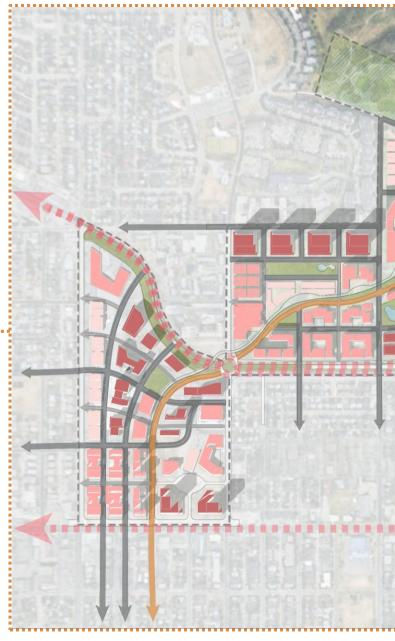


FIRST LAYER: Existing and New Open Space Network



SECOND LAYER: Roads & Pathways Network





THIRD LAYER: Built Form

A COMPLETE COMMUNITY

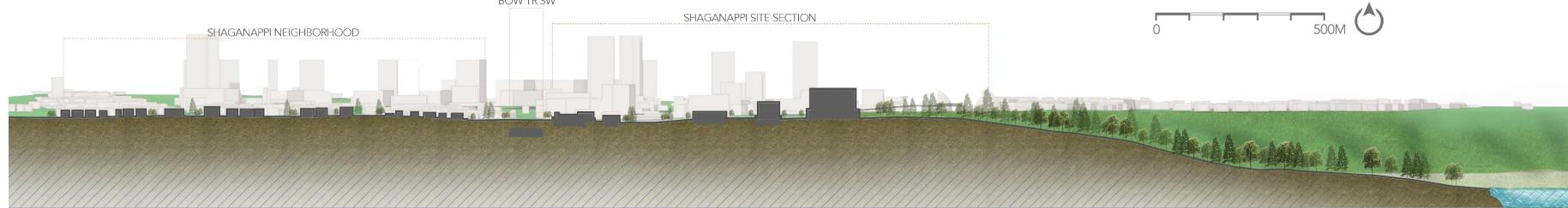
 \bigcirc

EUPHORIA MASTER PLAN DESIGN

Master Plan Framework

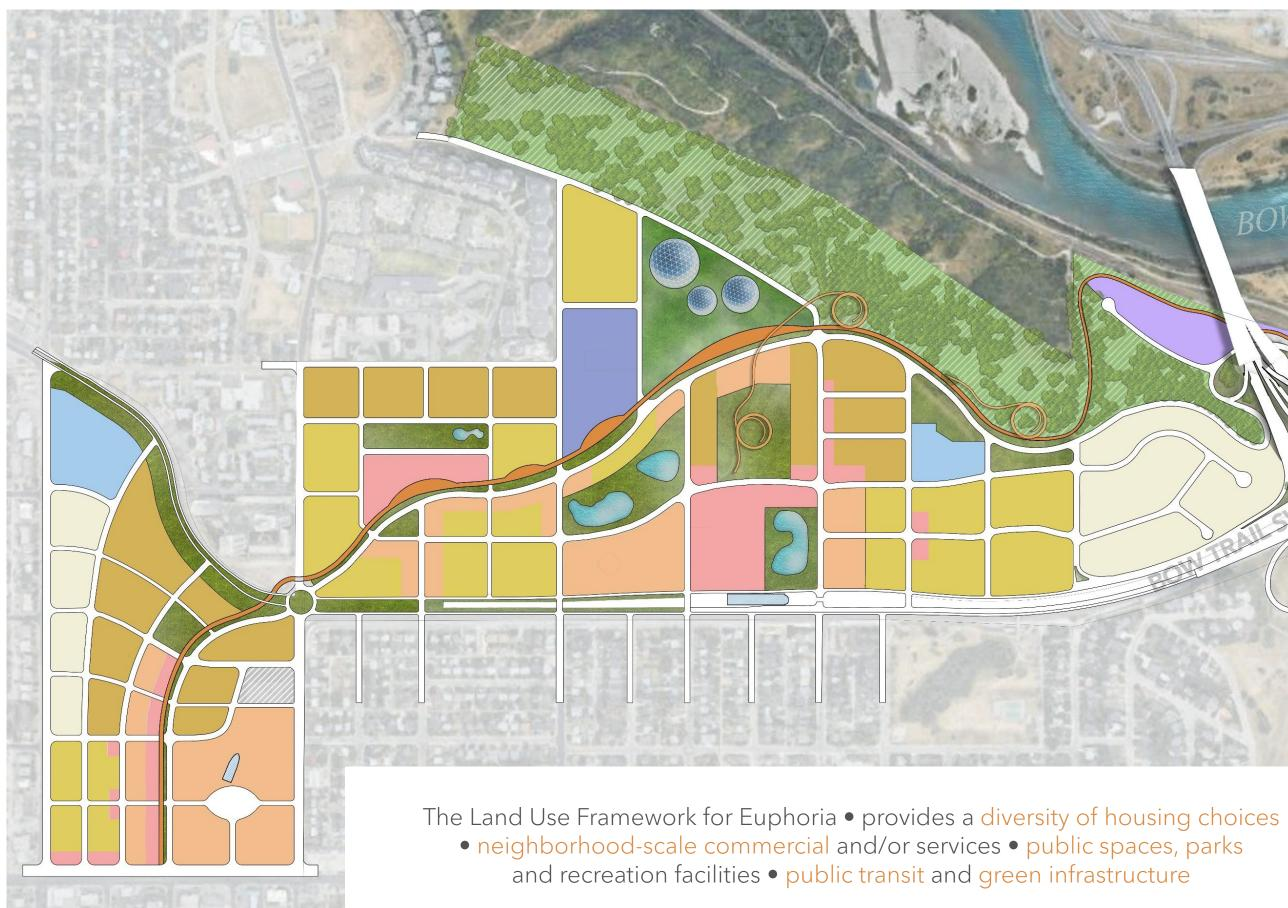
Euphoria repositions the site as the center of a connected region by integrating a welcoming, sustainable development with a cultural corridor bringing together people of diverse backgrounds in a comfortable and lively space





BUILT FORM – LAND USE

Master Plan Framework



 \cap

BOW

LOW DENSITY RESIDENTIAL MEDIUM DENSITY RESIDENTIAL HIGH DENSITY RESIDENTIAL COMMERCIAL MIXED-USE INSTITUTIONAL **COMMUNITY CENTER** INDUSTRIAL OPEN GREEN AREAS **ENVIRONMENTAL RESERVED** TRAIN STATIONS TO REMAIN LIBRARYTO REMAIN **GREEN HOUSES**



BUILT FORM – DENSITY

Master Plan Framework



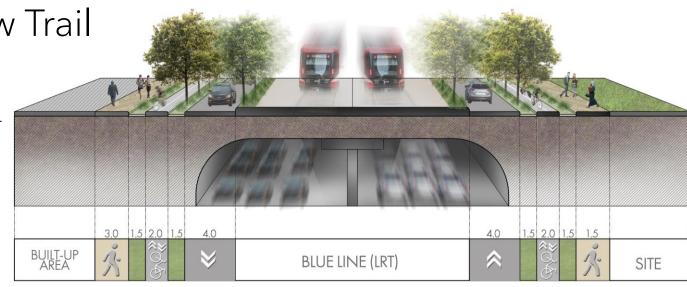


MOBILITY & URBAN INFRASTRUCTURE Street Network

Master Plan Framework

Softening the Bow Trail

- Segregating fast moving & slowmoving traffic
- Multi-modal street connections over pedestrian only or vehicle only connections



Bow Trail Street Section

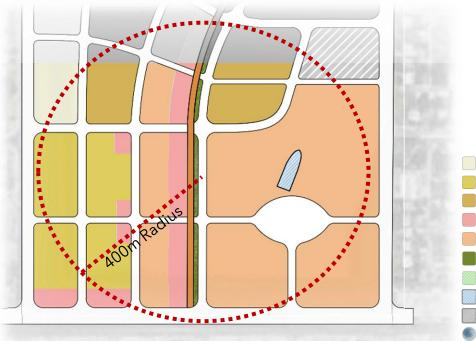
Real Action Street as connecting spine

- The Main Street connecting the whole site is pedestrian and transit oriented
- The multi-functional pathway "Celebration Ribbon" emphasizes people centric approach
- The Tree Boulevard acts as an ecological barrier



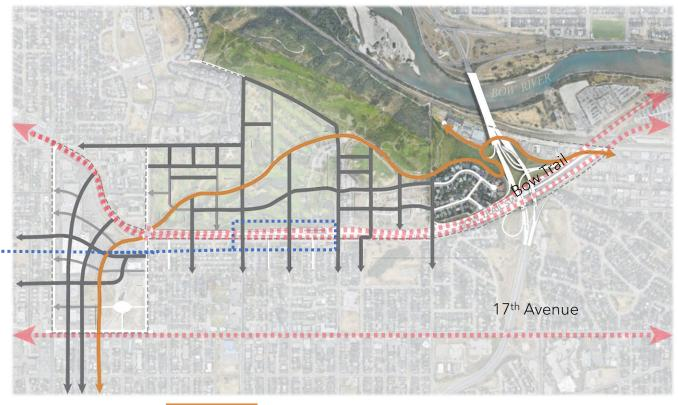
Celebration Ribbon Street Section

Transit Supportive Land Uses



- the transit street and public sidewalk
- Activity Centers, and Main Streets

Street Network



Main Street "Celebration Ribbon"

LOW DENSITY RESIDENTIAL MEDIUM DENSITY RESIDENTIAL HIGH DENSITY RESIDENTIAL COMMERCIAL MIXED-USE OPEN GREEN AREAS TRAIN STATIONS TO REMAIN LIBRARY TO REMAIN GREEN HOUSES

 Blocks not exceeding 500 meters on the perimeter in order to create a walkable environment of pedestrian-scaled streets and blocks Commercial development is oriented along the Main Street Large format retail should support a good pedestrian frontage along Highest densities occurring within 400m of Primary Transit Network,

Arterial Roads

Connector Roads

- Easily accessible transit stops which are integrated with adjacent multi-family residential or retail buildings
- Includes cycle tracks or on-street bike lines
- Connects to the Main Celebration Ribbon and green corridors
- Proposed street networks allows for universally accessible routes for users including pedestrians, cyclists, transit and motorists
- Seamlessly fuses with the existing street network and connects neighboring communities to the site

PUBLIC REALM & OPEN SPACE NETWORK

Master Plan Framework

Celebration Ribbon bringing people together

- Buildings oriented to the street creating a safe, comfortable pedestrian environment.
- Landscaped setbacks and elevation changes for residential units. Streetscape Character and Public Realm
- Celebration Ribbon offers flexible spaces for markets, festivals and other activities.



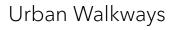


 Elevated Boardwalk has been provided as a nature trail and to enjoy the downtown and the Bow River views

Elevated Board Walk



Vancouver Island Park





Toronto Island Park

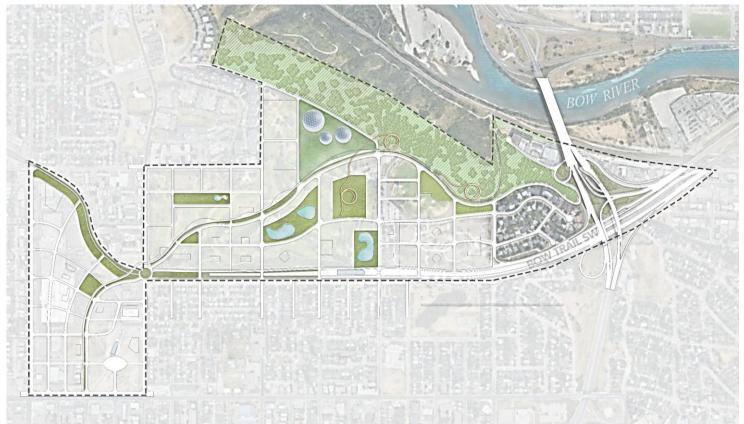
Flexible usage of the Main Street "Celebration Ribbon"



3 Interlinked Green Spaces

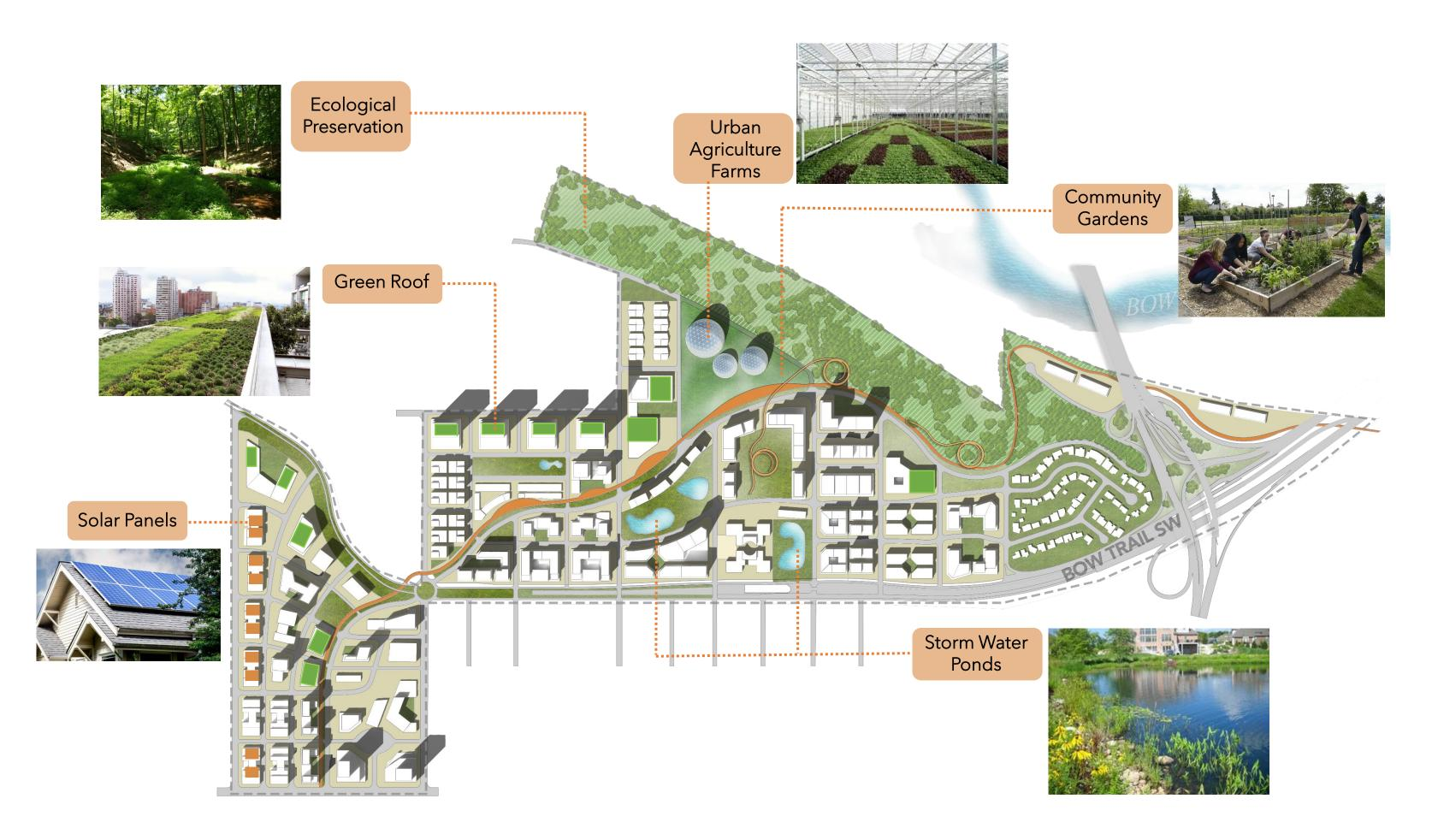
- Neighbourhood parks have been provided within a fiveminute walk of all residents
- A hierarchy of parks and public spaces have been created which are interconnected to adjacent neighborhoods by pathways and complete streets
- Green Boulevard acts as an ecological barrier between traffic and pedestrian experience

Green Space Network



ENVIRONMENT & ECOLOGY

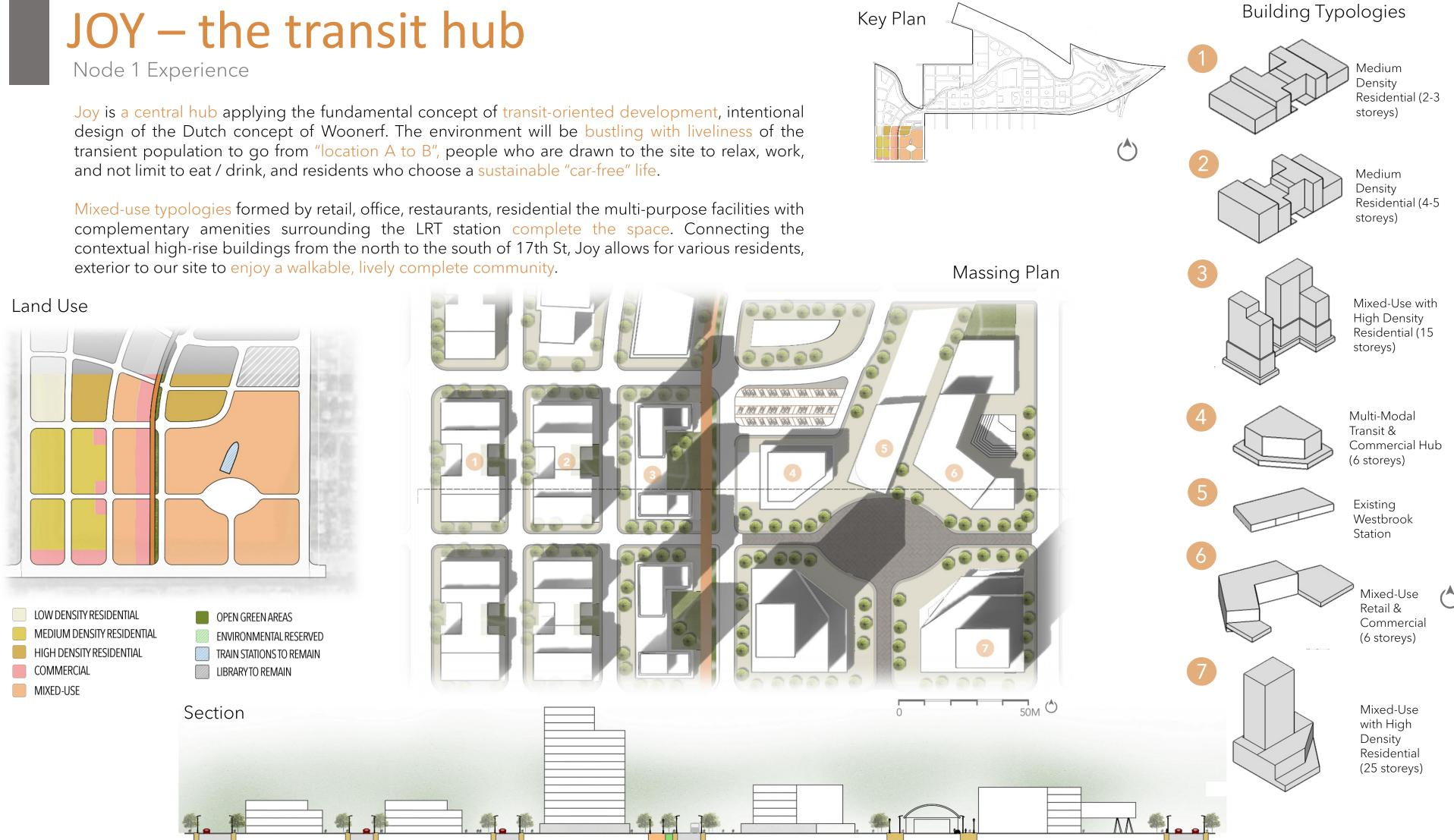
Master Plan Framework



EXPERIENCING EUPHORIA



design of the Dutch concept of Woonerf. The environment will be bustling with liveliness of the transient population to go from "location A to B", people who are drawn to the site to relax, work, and not limit to eat / drink, and residents who choose a sustainable "car-free" life.



JOY – the transit hub

Node 1 Experience

Inspirations



Transit Hub Redevelopment, Kitchener Downtown



Union Station Redevelopment, Toronto, Ontario

View to the Mixed-Use residential building





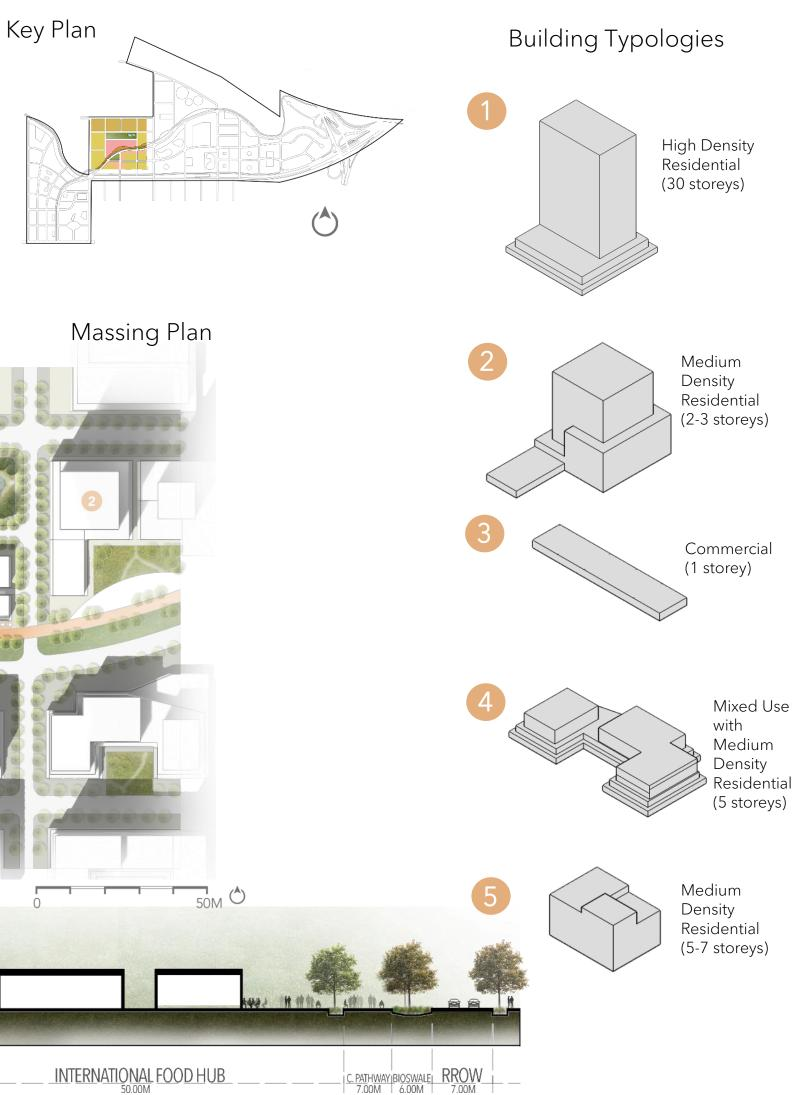
BLISS – international food hub

Node 2 Experience

Surrounded by medium and high residential, and contextually surrounded by more high-rise buildings, Bliss - International Food Hub demonstrates an innovative design integrating the urban experience, and culture within a residential zone. Bliss is built to the human-scale, lined with outdoor patio furniture that flow out of the shops, and urban furniture lining the edge they fully take advantage of the south facing sun while providing "eyes on the street" ideology and complexity.

Many people will place this node as a must needed stop as they walk, bike, or drive through Euphoria and the Celebration Ribbon. Bliss acts as another central gathering location for all demographics who would like to experience different cultures travelling through the Celebration Ribbon and Euphoria.





BLISS – international food hub

Node 2 Experience


Inspiration

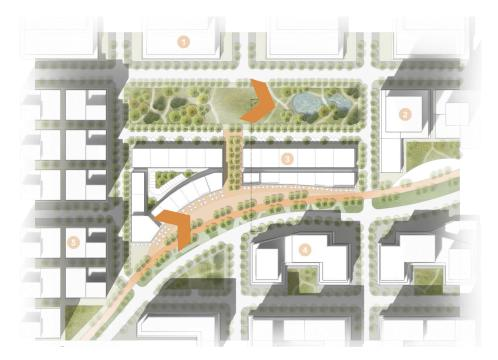


Café Van Gogh, France

View to the Central Park







View from the patio looking at the multi-functional open area & celebration pathway

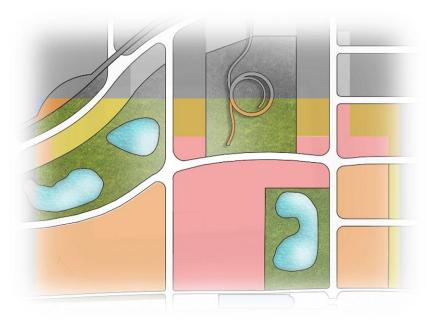
OASIS – the farmer's market

Node 3 Experience

Harmonization of green space and built form, Oasis is a space of diversified land uses. Contextually this location is boarded by the Shaganappi Point transit stop to the south, and beyond are more residential parcels. In addition to the built form, Oasis is also surrounded by green spaces, "an oasis in the midst of built form". Focusing on the commercial aspects, produce derived from green houses go not only to the farmers market and shops, but to the entire site.

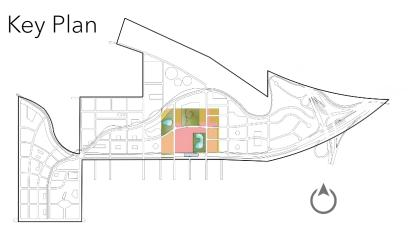
Tying together the people of all ages from the seniors housing to the multi-generational housing. Each façade of the building has programs that would suit various groups of users promoting imageability, and enclosure even with the open green areas. Oasis is a place to gather, shop and connect with family, as well being a place for meditation and building on positive mental health.

Land Use

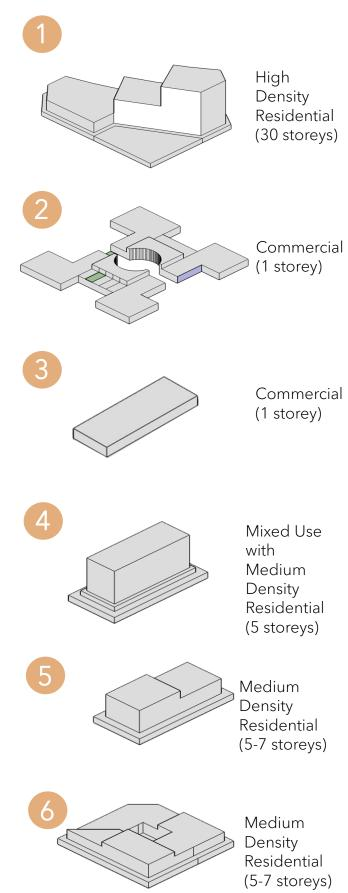


LOW DENSITY RESIDENTIAL MEDIUM DENSITY RESIDENTIAL HIGH DENSITY RESIDENTIAL COMMERCIAL MIXED-USE OPEN GREEN AREAS





Building Typologies



Massing Plan

OASIS – the farmer's market

Node 3 Experience

Inspirations



Kennedy Center for Theatre and the Studio Arts: Clinton, United States



Paper Mill: West Sydney, Australia

View from the storm water pond looking at the Farmer's Market



