Bend in the Bow

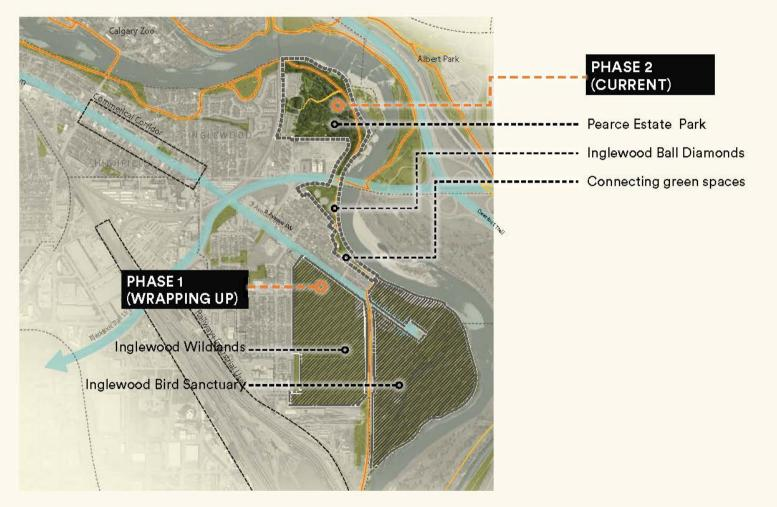
Phase 1 Stakeholder Workshop #5 Bend in the Bow

Agenda

- INTRODUCTION
- ENGAGEMENT RECAP / WHAT WE'VE DONE
- NEXT STEPS

Calgary 🎪

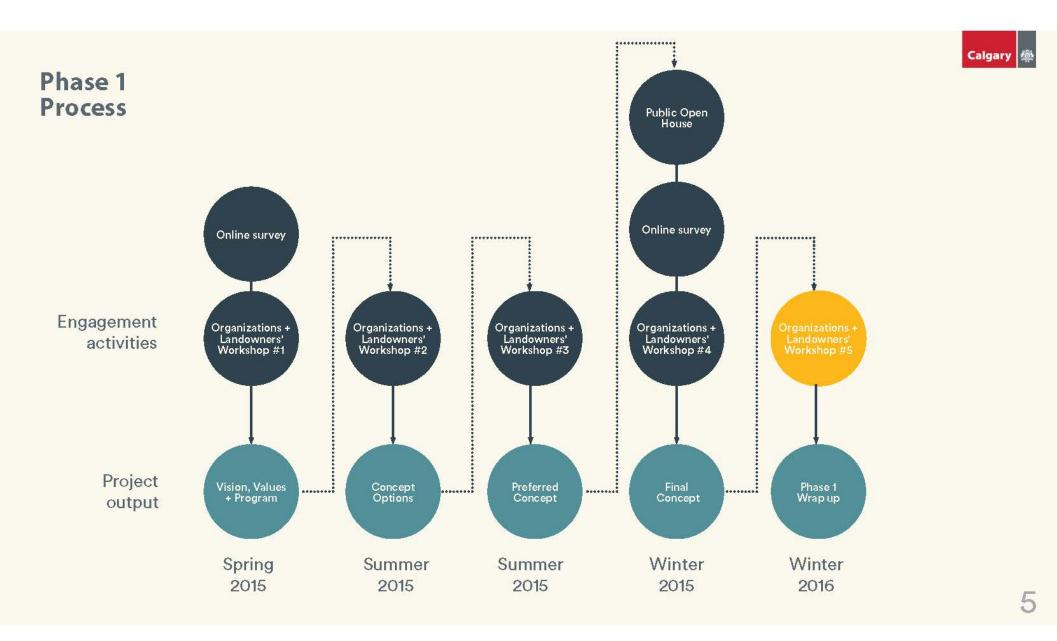
Introduction





Design Development Plan (DDP) Process






Bend in the Bow

Engagement Recap



Online Survey #1 ISSUES AND OPPORTUNITIES





What I Like About the Area...



This Needs Improvement ...



In the Future I Would Like ...



Workshop #2 VISION + VALUES

What we asked:

- Comment on Themes and Value Statements
- Have we missed anything?

What we heard

Conservation:

 protect natural environment, balance human activity and habitat preservation

Use + Program

 enhance heritage and culture, active amenities in Phase 2, multiseason programming

Access + Connectivity

 better signage, enhance connections, access options for variety of users

Maintenance + Safety:

 include in park design, keep people on trails

What We Did

- Incorporated natural, cultural and educational elements
- Optimized trails away from critical habitat and nesting areas;
- Routed trails to key educational, natural and cultural points of interest;
- Focused on connectivity from different areas outside the park;



Workshop #2 PROGRAMMING

Programming

Programming Types	Supported	Unsupported	Non-Consensus
Artifact-Based Exploration	•		
Citizen Science	•		
Digital Experience	•		
Drop-in Activities	•		
Events + Festivals	•		
Friend + Volunteer Groups	•		
Guided Tours	•		
Heritage Programs	•		
Inquiry-Based Exploration			٠
Leisure Activities	•		
Live Performance			٠
Night Time Activities			•
Research + Experimentation	•		
Self-Guided Tours	•		
Special Occasions	•		
Temporary Exhibitions	•		
Wildlife Cameras			٠
Wildlife Demonstrations		٠	
Winter Attractions + Programs	•		

Augmented Reality		
Environmental Graphics	•	
Gateway Entrances	•	
Hands-On Interactives	•	
Viewfinders		•
Bird Hides	•	
Children's Facilities	•	
Observation Platforms + Towers	•	
Outdoor Classrooms		
Rest Nodes	•	
Trails & Customized Visits	•	
Wetlands + Wildlands	•	
Bio-Remediated Parks	•	



Concept Evolution





Concept Option 1 Workshop #3

Concept Option 2 Workshop #3

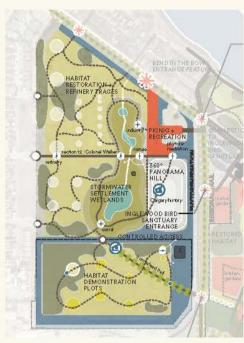
Revised Design Workshop #4 Open House Online Survey



Final Design Workshop #5

Calgary 👼

Wildlands - what we've heard



Concept Option 1

Concept Option 2

HABITAT RESTORATION + REFINERY TRAGES

STORMWATER SETTLEMENT WETLANDS

....

NGLEWOOD BIRD SANGTUARY ENTRANGE PLATEAU

ABITAT DEMONSTRATI

- Work with ongoing phytoremediation efforts
- historical tank traces are acceptable
- enhance restoration efforts undertaken by Wildlands Society
- active stormwater treatment / ponds not desirable / feasible
- restoring constructed wetland would be difficult



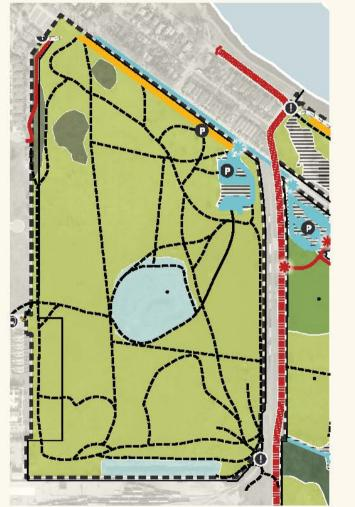
Revised Design

Final Design

- Support for providing habitat + program enhancements
- Support for telling story of redamation
- Support for tank traces
- Mixed support for allowing constructed wetland to undergo natural succession
- Some preferred existing "informal" trail network,
- Some requested fewer trails

Wildlands - proposed vs. existing





Calgary



Wetlands

Wildlands - final concept





W2Wildlife hide





W3Transformer Sstation

5 V	1	-	-	11
122		-		M
A DECISION OF STREET, I DECISION		12		
		*		



W5^{Phytoremediation}

Wetland to woodland

W6^{Separator} trench



W7 Enhanced wildlife habitat

Calgary



W8 Refinery tank traces



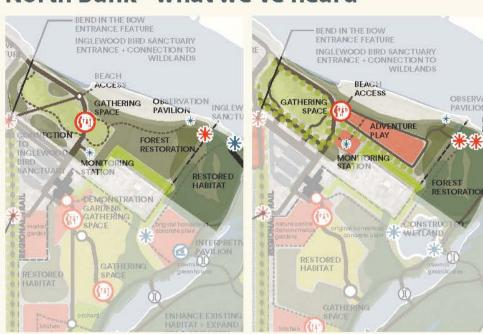
W9Grand Trunk railway line (New Here)

Elements Removed:

- Trails better aligned with existing
- Community connections have been reconfigured

North Bank - what we've heard

Calgary



Concept Option 1

- **Concept Option 2**
- Coordinate with riparian restoration underway
- Investigate integration of gravel bar
- Maintain 30m buffer from bank swallows
- Natural play area is acceptable
- Create formal trails to minimize braiding





Revised Design

OBSERVAT

PAVILION

**

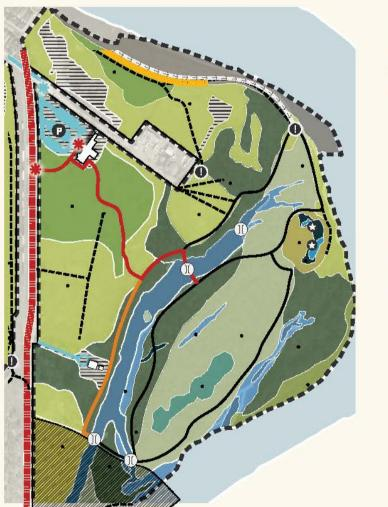
IN IN

Final Design


- Support for telling the story of flooding + the river
- Play area received mixed support
- First Nations encampment site could be problematic from a conservation point of view

North Bank - proposed vs. existing

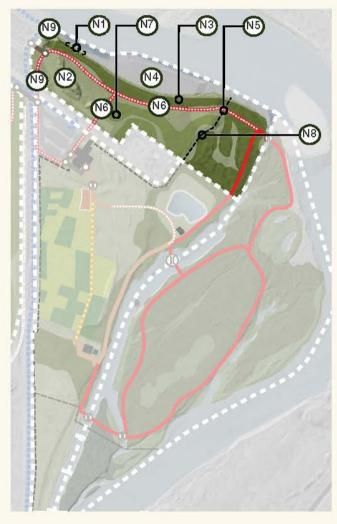




Calgary



North Bank - final concept





N1 Bank Swallow Colony



V2 Native Meadow Restoration

N3IBS Restoration Project

N4 Gravel Bar Access



N7Air Quality Monitoring Station

Calgary



BIBS Fence (New)



OIBS Gateway

Elements Removed:

- Natural Play Area
- First Nations Encampment Excavation Site
- Extent of new trails has been reduced



N5^{IBS Entrance} Gate (New)



N6 Formalized Pathways (Revised)

The Island - what we've heard

Calgary 🙊



Concept Option 1

Concept Option 1

- Minimize trails in the core of the riparian forest
- Explore lagoon fish habitat improvements, so long as impacts to birds are minimized
- Covered shelter is acceptable
- Keep bird banding area restricted



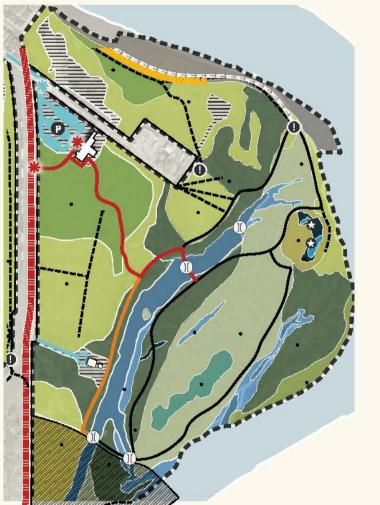
Revised Design

Final Design


- Support for telling the story of flooding + the river
- Spur trails not supported
- Wildlife blinds locations could be improved
- History of conservation efforts supported
- Maintain restricted access to bird banding area

The Island - proposed vs. existing

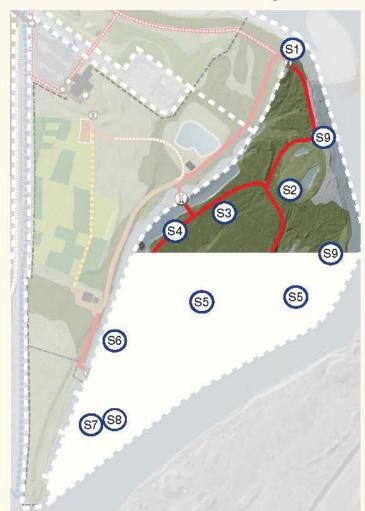




Calgary 🎪



The Island - final concept









A Bridge viewing scope

Lagoon inlet (New)

S2Wildlife hide

S3 Goose S3 islands



S5 Riparian Forest



S6Fish hatchery



S7 Bird banding area (No public access)



SO Fish passable weirs (No public access)



Section Restoration

Elements Removed:

- Osprey Nesting Towers
- New bridge
- No spur trails



Walker Homestead - what we've heard



Concept Option 1

Concept Option 1

RESTOR

- Maintain federal status of bird sanctuary
- Sensitively incorporate cultural + heritage components
- Evaluate the feasibility of stormwater wetland
- Incorporate history of Chinese market gardens



Revised Design

Final Design

- Walker + sawmill history were supported
- History of conservation efforts supported
- Agricultural traces / habitat enhancement supported (if done properly)
- Additional trails mixed support
- Market garden mixed support
- Picnic area mixed support


Calgary 🚎

Walker Homestead - proposed vs existing





Calgary 续



Vegetation Survey Point

Walker Homestead - existing conditions





Wetlands

Calgary



- 😧 Rare Plant Location Canada Waterweed
- Vegetation Survey Point

Walker Homestead - final concept





Demonstration market garden







Conservation lookout

Walker House + grounds



) Stormwater pond (Revised)

Formal pathway



P8 Bird banding area

Reclaimed monitoring access (New)



5 Native market garden traces

Elements Removed:

- Native Meadow Walk
- Outdoor Classroom
- Existing trail to lagoon removed
- Extent of new trails has been reduced





Calgary

Bend in the Bow

Wrap Up + Next Steps